



Ecosystem Services of European Wetlands – Overview of Current Situation and Future Perspectives

Tomasz Okruszko WULS
Mike Ackreman CEH
Harm Duel Deltares
Marina Florke CESR
Christof Schneider CESR
Mateusz Grygoruk WULS






Outline



- Intro
- SCENES project & wetlands there
- Method
 - set of wetlands
 - ecosystem services
 - modelling
 - thresholds
 - analysed scenarios
- Results
- Conclusions

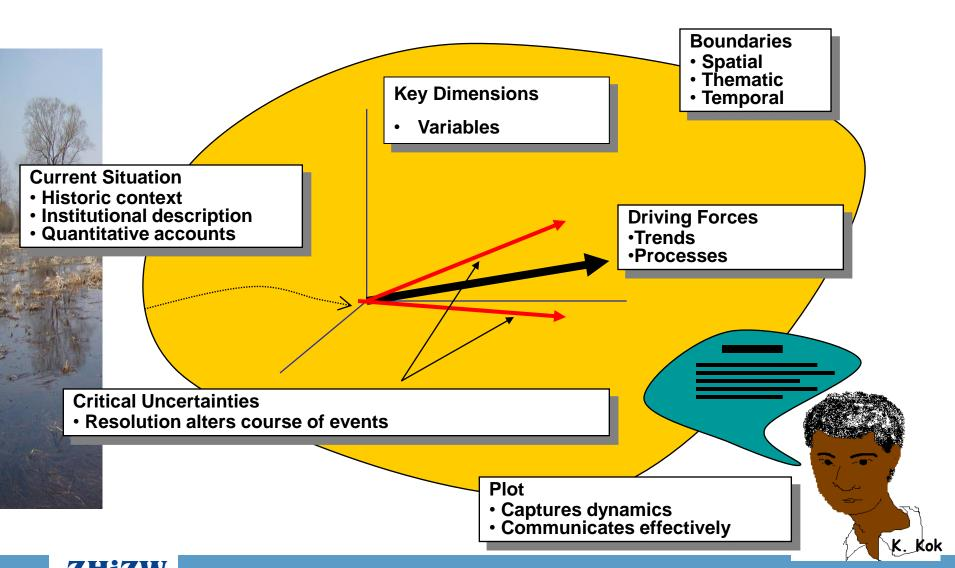


Intro – considered wetland types





Intro – a scenario overview







What is NOT a scenario?

Scenarios are not **forecasts**, **projections**, or **predictions**.





Intro – 6 FP Scenes project



To develop and analyze a set of **scenarios** of Europe's freshwater futures up to 2050

The scenarios:

- provide reference point for strategic planning
- alert policymakers and stakeholders
- allow river basin managers to test water plans





Intro – Scenes quantify analysis

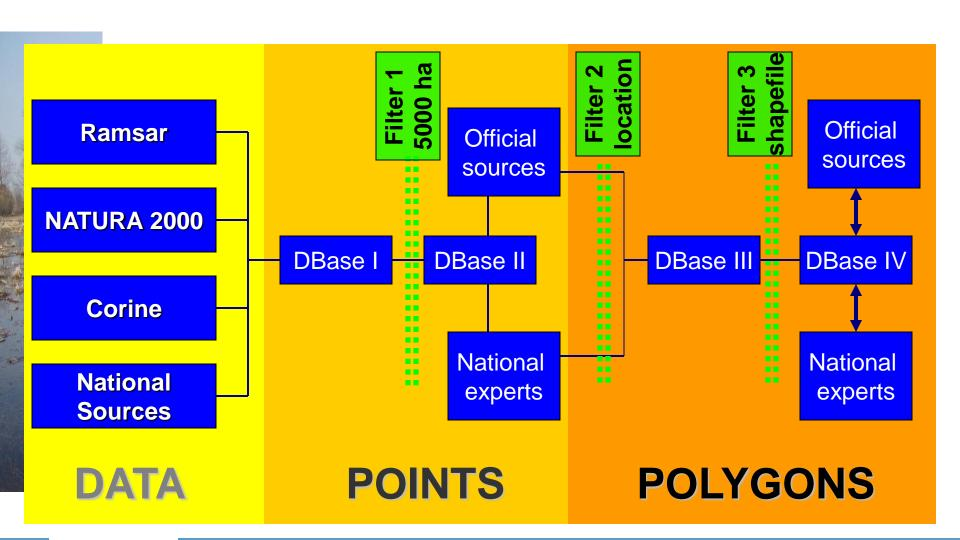


- Analysing the socio-economic and environmental and ecological impact of changes in water resources for different water system services and water sectors
 - agriculture (irrigation), biodiversity, drinking water supply and sanitation, recreation and tourism, industry, hydropower, cooling water
 - clustered in 4 groups
 - ✓ water for food
 - ✓ water for nature
 - √ water for people
 - ✓ water for industry
- Quantification by using indicators





Methods – data set

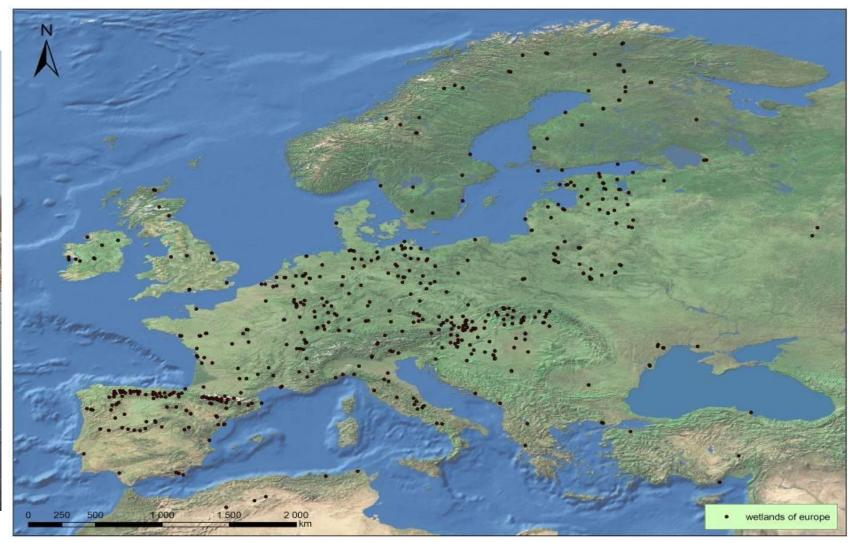






Example: dbase II, wetlands >5000 ha, 470 centroids



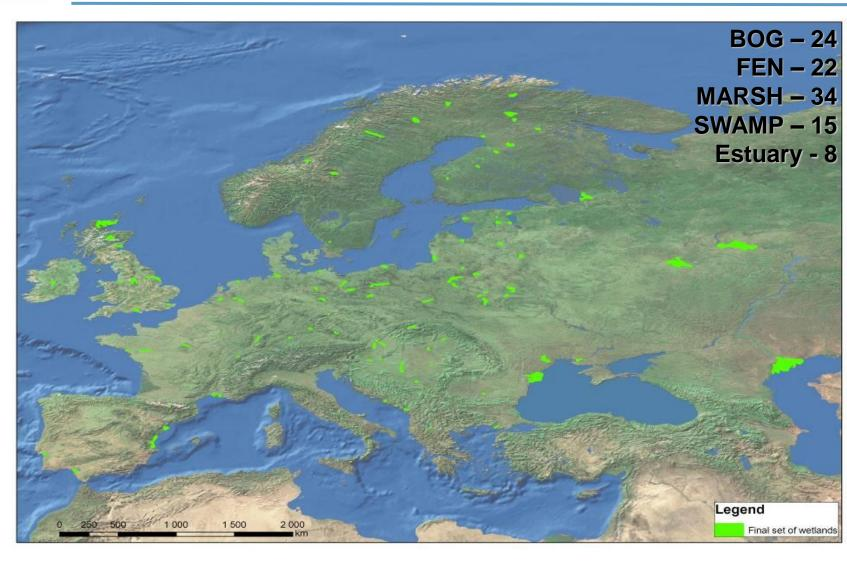






Example: dbase IV, wetlands >5000 ha, 103 polygon shapefiles









Hydrological types of wetlands









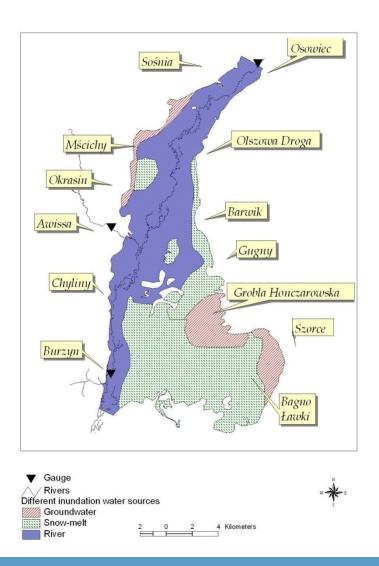






Example: Biebrza, different hydrological types in one wetland









Ecosystem services considered



Carbon storage



Habitat for birds



Habitat for vegetation



Production



Fish spawning

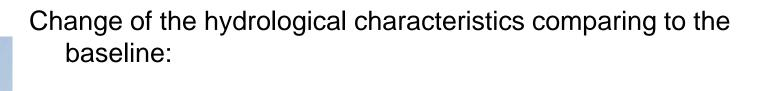


Nutrient removal





Methods – when service is lost?

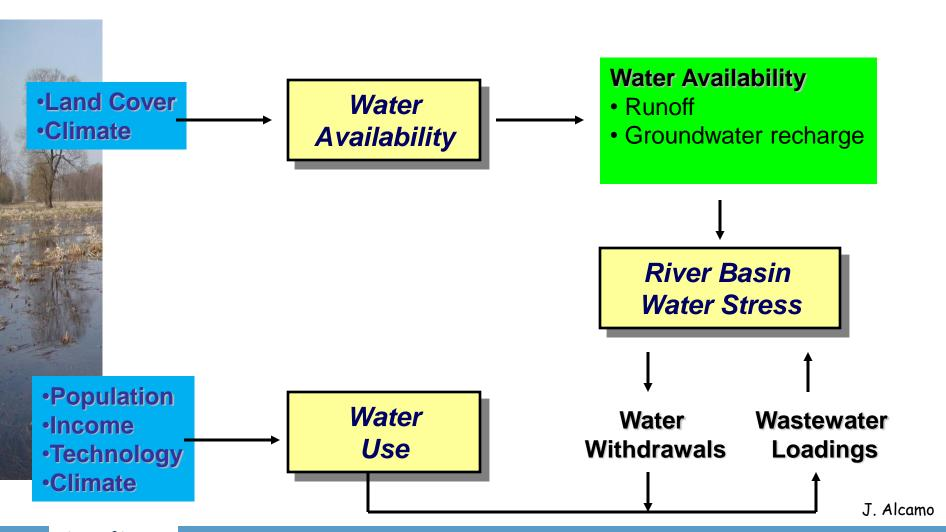


- Habitat for birds
 no inundation or change of timing of inundation(S,M) or water balance negative
 (B,F)
- Fish spawning
 no inundation (M,S) or loss of 25 % of freshwater inflow (E)
- Habitat for vegetation
 no inundation (S,M) or water balance negative (B, F)
- Carbon storage
 water balance negative (B,F)
- Nutrient removal no inundation (S,M)
- Production of goods
 no inundation (S,M) or water balance changed by +100% (F)





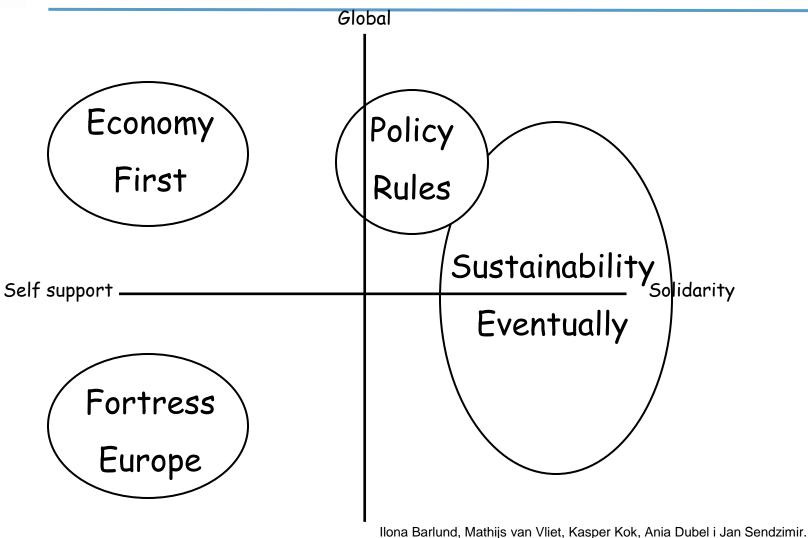
Methods – WaterGAP 2 model overview





Methods – socio-economic scenarios





Regional



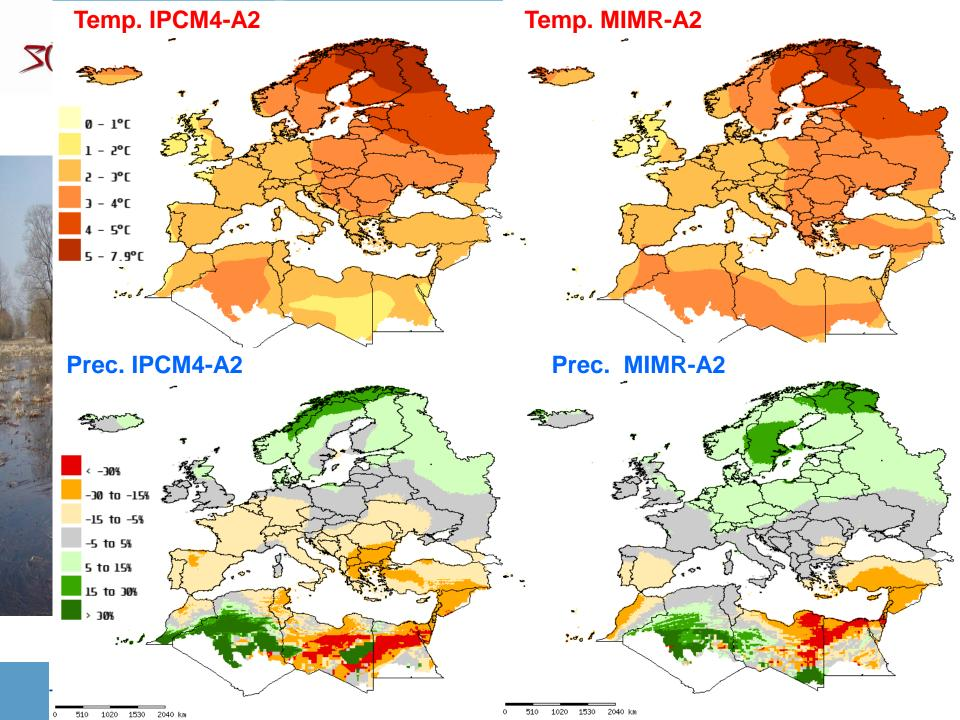


Methods – GCM & CC emission scenario

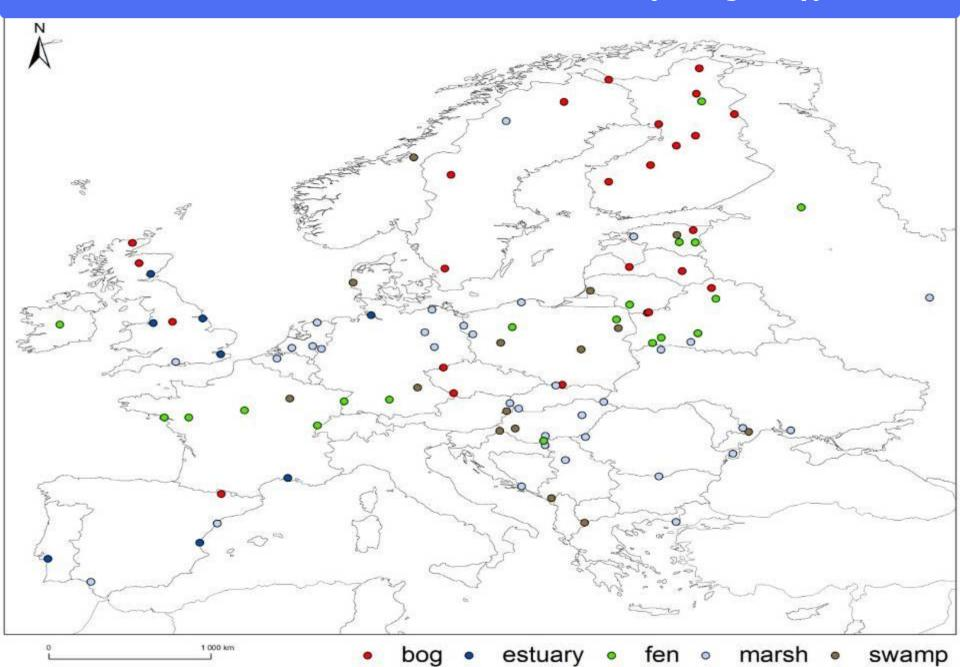


- In SCENES project two combination for Climate Change has been chosen and described by Global Circulation Models using A2 emission scenario:
- The IPSL-CM4 model from the Institute Pierre Simon Laplace, France representing an A2 scenario (IPCM4-A2).
 The MICRO3.2 model from the Center for Climate System Research, University of Tokyo, Japan representing an A2 scenario (MIMR-A2).
- A2 emission scenario has been chosen by Pan-European Panel of experts;
- CC approach: difference between the GCM results for 2015-2045 (2025) and for (2040-69) and the reference climate 1961-90
- Variables: air temperature & precipitation

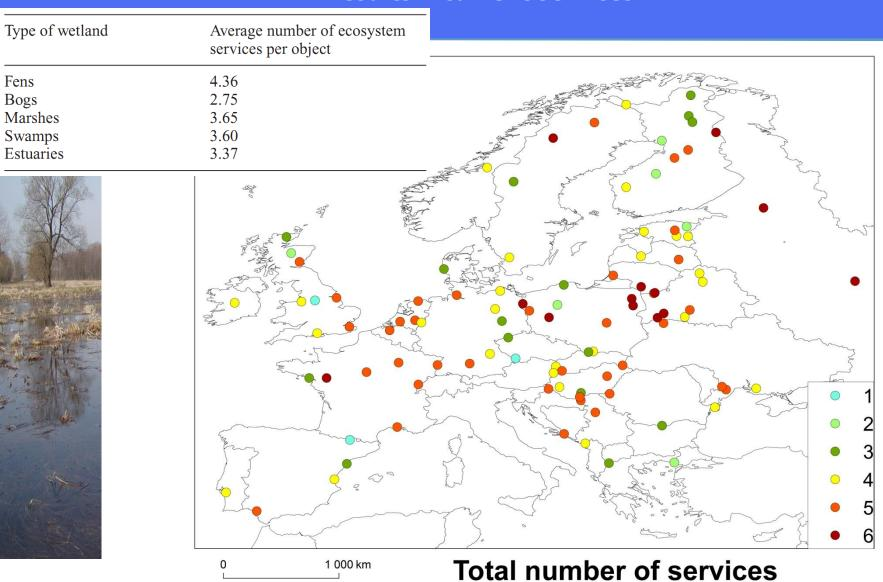




Results – 103 set of wetlands of dominant hydrological type



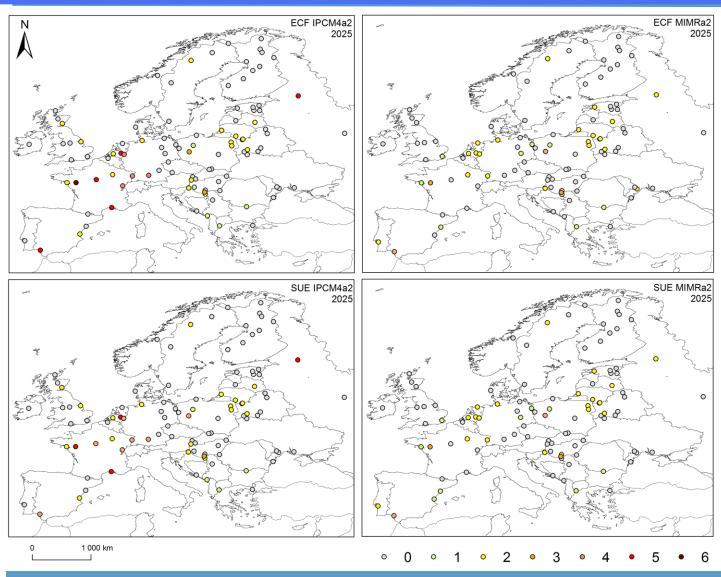
Results – current services





Results – year 2025 compared to present

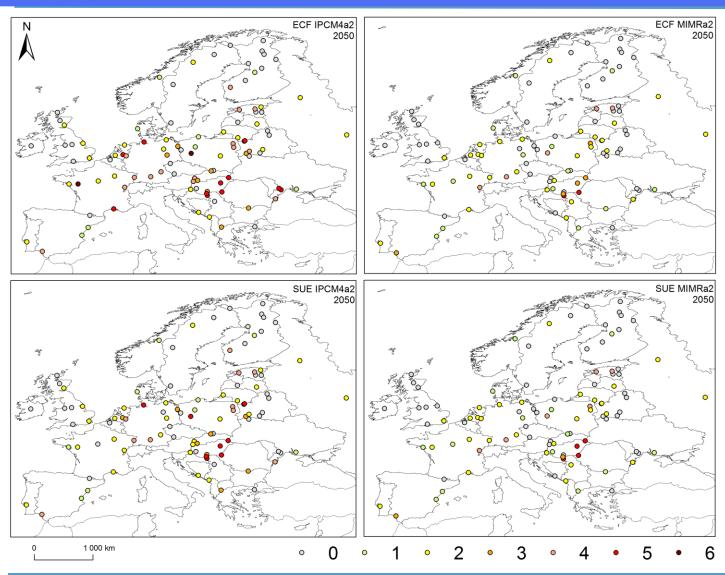






Results – year 2050 compared to present









Results – summary

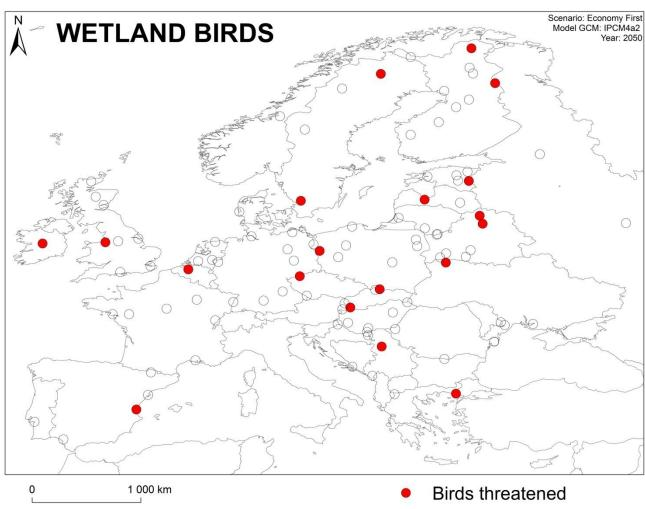
In total 441 services now



	Ecosystem services						
SCENARIO	Wetland Bird	Wetland vegetation	Carbon storage	Production of goods	Nutrient removal	Fish spawning	Lost
2025_ECF_IPCM4a2	43	67	46	72	72	46	95
2025_SUE_IPCM4a2	43	· 67	48	72	73	45	93
2025_ECF_MIMRa2	46	74	48	77	83	49	64
2025_SUE_MIMRa2	47	74	48	77	83	49	63
2050_ECF_IPCM4a2	21	47	36	55	54	21	207
2050_SUE_IPCM4a2	28	55	40	59	60	30	169
2050_ECF_MIMRa2	32	67	46	73	75	31	117
2050_SUE_MIMRa2	32	67	46	73	75	30	118

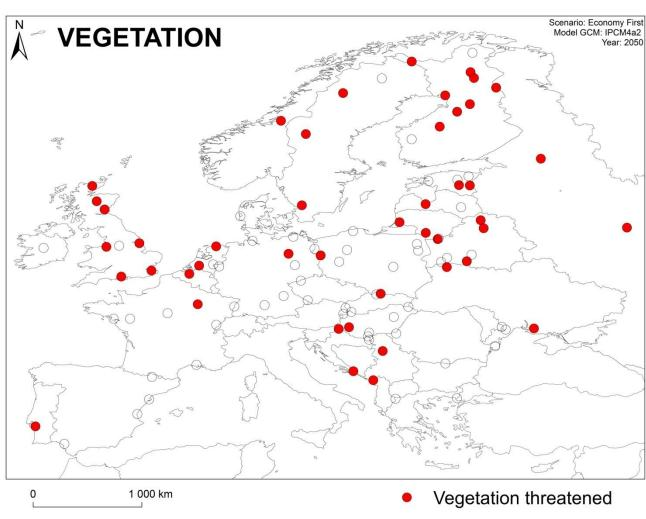






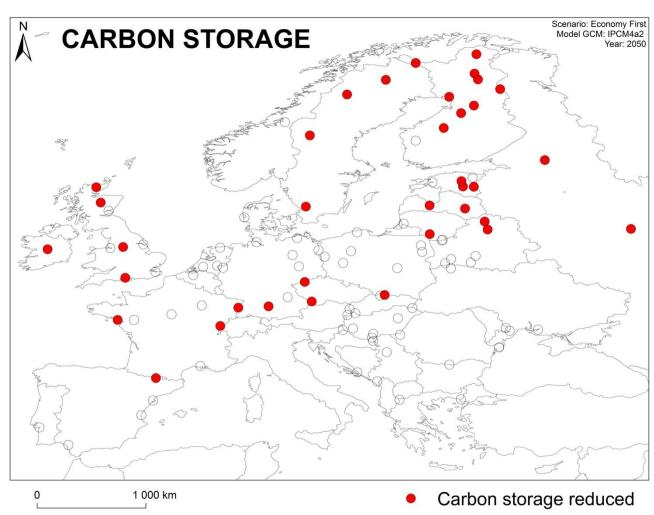






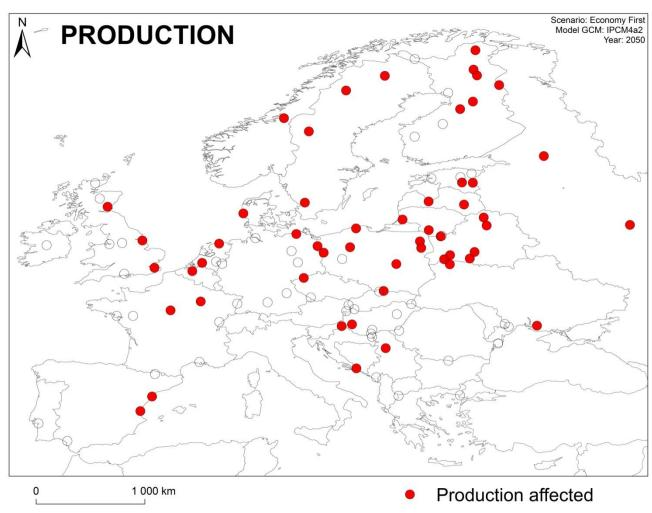







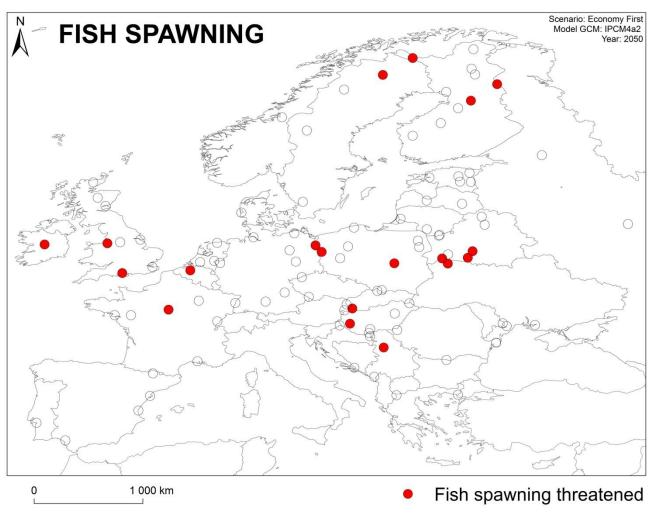






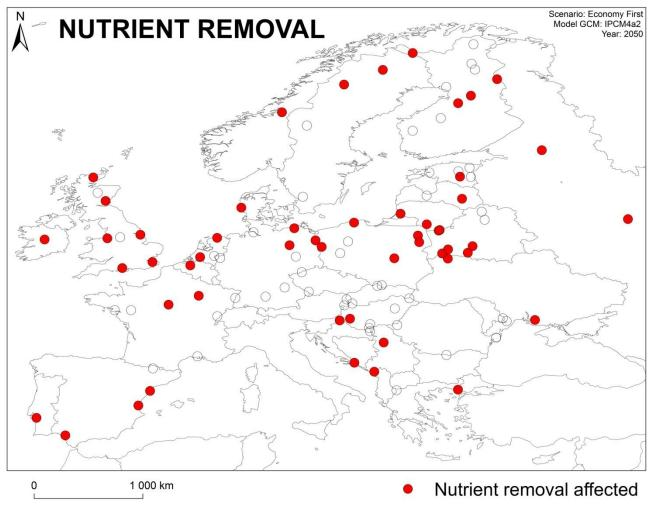
















Conclusions



- We may face a very strong deterioration of wetlands ecosystem services in Europe;
- Very strong Climate signal pattern of changes follows then pattern of GCM results;
- Riparian wetlands more vulnerable due to shift in flooding and water use (in some regions) then fens and bogs (located in less affected regions of Europe);
- Lack of European wetlands inventory and assessment(s) of current status;





Conclusions- things to do ...



- Definitions, classifications, data bases, etc.;
- Parameterisation of ecosystem services
- Scale issue and local models;
- Assessment of the small wetlands on continental scale;
- Climate Change downscaling;

Desk job important but ...







References



- Acreman, M.C., Blake, J.R., Booker, D.J., Harding, R.J., Reynard, N., Mountford, J.O. & Stratford, C.J. 2009
 A simple framework for evaluating regional wetland ecohydrological response to climate change with case studies from Great Britain. *Ecohydrology* 2, 1-17.
- Alcamo, J., Döll, P., Henrichs, T., Kaspar, F., Lehner, B., Rösch, T. & Siebert, S. 2003, Development and testing of the WaterGAP 2 global model of water use and availability. Hydrological Sciences 48(3), 317-337.
- Chormański J., Okruszko T., Ignar S., Batelaan O., Rebel K.T., Wassen M.J., 2011 Flood mapping with remote sensing and hydrochemistry: A new method to distinguish the origin of flood water during floods, Ecological Engineering 37: 1334-1349
- Okruszko T., Kijańska M., 2003: Viewing Wetlands as Water Users in Integrated River Basin Management Plans. International Journal of Ecology and Environmental Sciences, Special Issue: Wetlands and Agriculture, Vol. 29, No 1.
- Okruszko T., Kiczko A., 2008: Assessment of water requirements of swamp communities: the river Narew case study. Publications of the Institute of Geophysics of the Polish Academy of Sciences 2008, Vol. E-9 (405), s. 27-39, Warszawa
- Okruszko, T., Duel, H., Acreman, M., Grygoruk, M., Flörke, M. and Schneider, C., 2011. Broad-scale
 ecosystem services of European wetlands—overview of the current situation and future
 perspectives under different climate and water management scenarios. Hydrological Sciences
 Journal, 56(8), 1–17.
- Piniewski, M., Laizé C.L.R., Acreman, M.C., Okruszko, T., Schneider, C. 2012. Effect of climate change on environmental flow indicators in the Narew basin, Poland. Journal of Environmental Quality. DOI:10.2135/jeq2011.0386
- Photographs used in this presentation: G. and T. Klosowscy, C. Werpachowski,

